
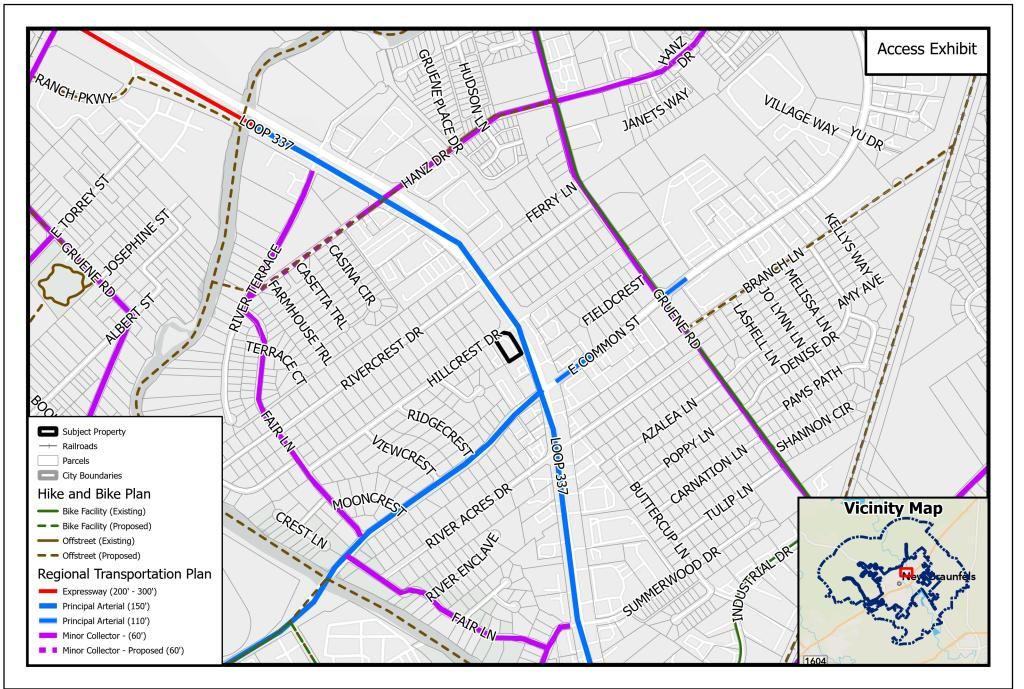




SUP23-081 SUP for Tattoo Shop



Source: City of New Braunfels Planning Date: 3/9/2023



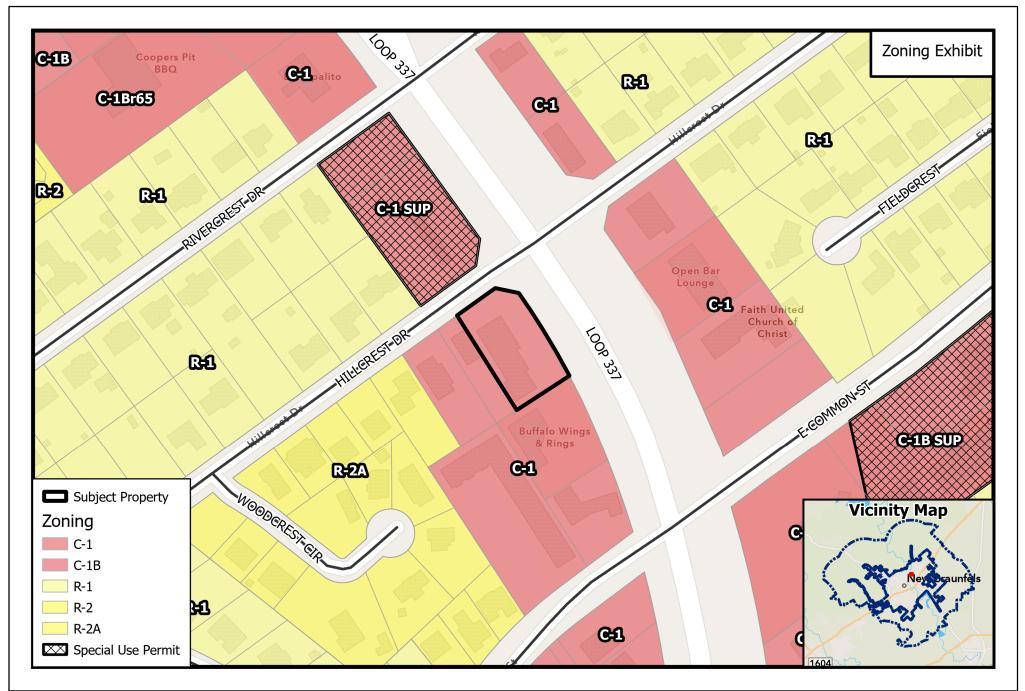


Y:\ZoneChange & SUPs\2023\SUP23-081 - 987 Loop 337 - SUP for Tattoo

SUP23-081 SUP for Tattoo Shop



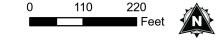
Source: City of New Braunfels Planning Date: 3/9/2023



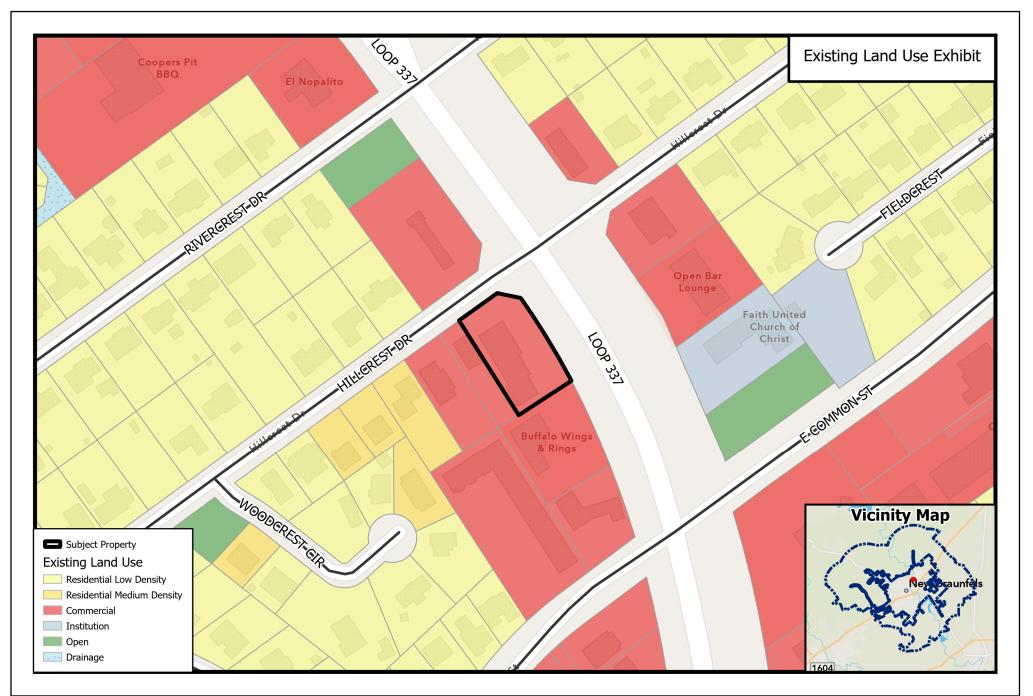


Y:\ZoneChange & SUPs\2023\SUP23-081 - 987 Loop 337 - SUP for Tattoo

SUP23-081 SUP for Tattoo Shop




Source: City of New Braunfels Planning Date: 3/9/2023





SUP23-081 SUP for Tattoo Shop



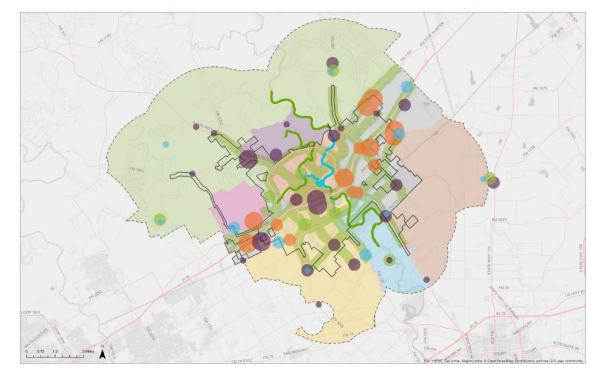
Y:\ZoneChange & SUPs\2023\SUP23-081 - 987 Loop 337 - SUP for Tattoo

Source: City of New Braunfels Planning Date: 3/9/2023



- Located in the New Braunfels Sub-Area
- within the Transitional Mixed-Use Corridor
- Near an existing market center, civic center and an employment center.

Future Land Use Map



- Action 1.3: Encourage balanced and fiscally responsible land use patterns.
- Action 1.6: Incentivize infill development and redevelopment to take advantage of existing infrastructure.
- Action 3.3: Balance commercial centers with stable neighborhoods