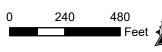
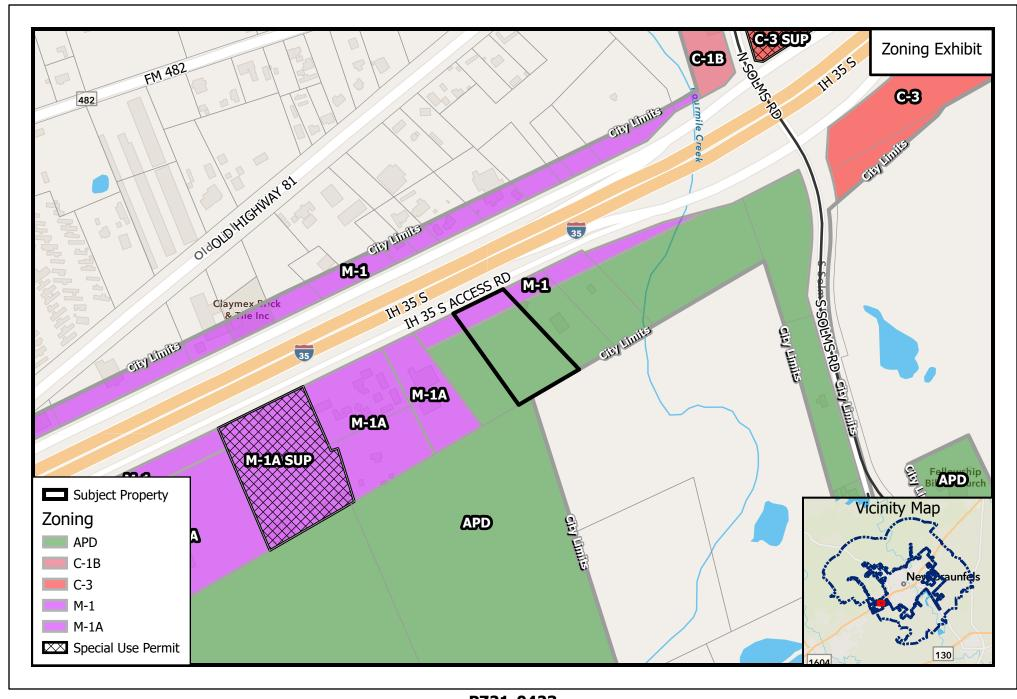




PZ21-0423 Zone Change M-1 and APD to M-1A





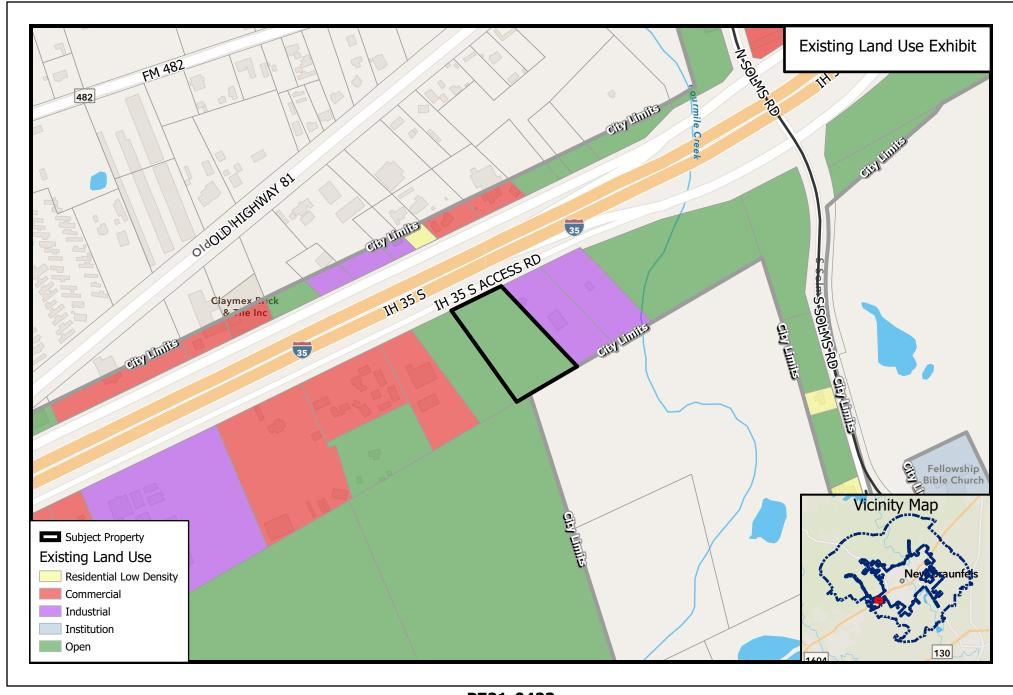


PZ21-0423 Zone Change M-1 and APD to M-1A




for use by the City of New Braunfels. Any use or reliance on this map by anyone

else is at that party's risk and without liability to the City of New Braunfels, its officials or employees for any discrepancies, errors, or variances which may exist.





PZ21-0423 Zone Change M-1 and APD to M-1A



DISCLAIMER: This map and information contained in it were developed exclusively for use by the City of New Braunfels. Any use or reliance on this map by anyone

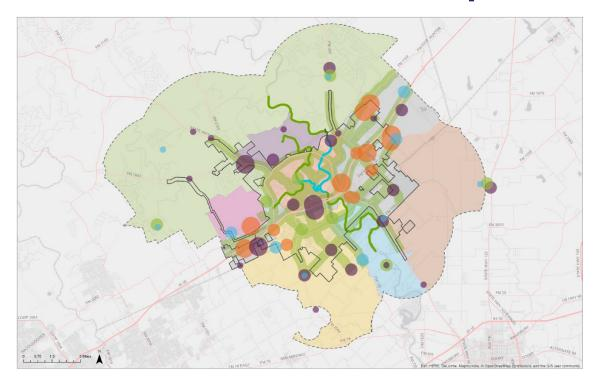
else is at that party's risk and without liability to the City of New Braunfels, its officials or employees for any discrepancies, errors, or variances which may exist.





- Located in the Oak Creek Sub-Area
- ♦ Along a Transitional Mixed-Use Corridor
- Near Existing Market and Employment Centers

Future Land Use Map



- Action 1.3: Encourage balanced and fiscally responsible land use patterns.
- Action 1.6: Incentivize infill development and redevelopment to take advantage of existing infrastructure.