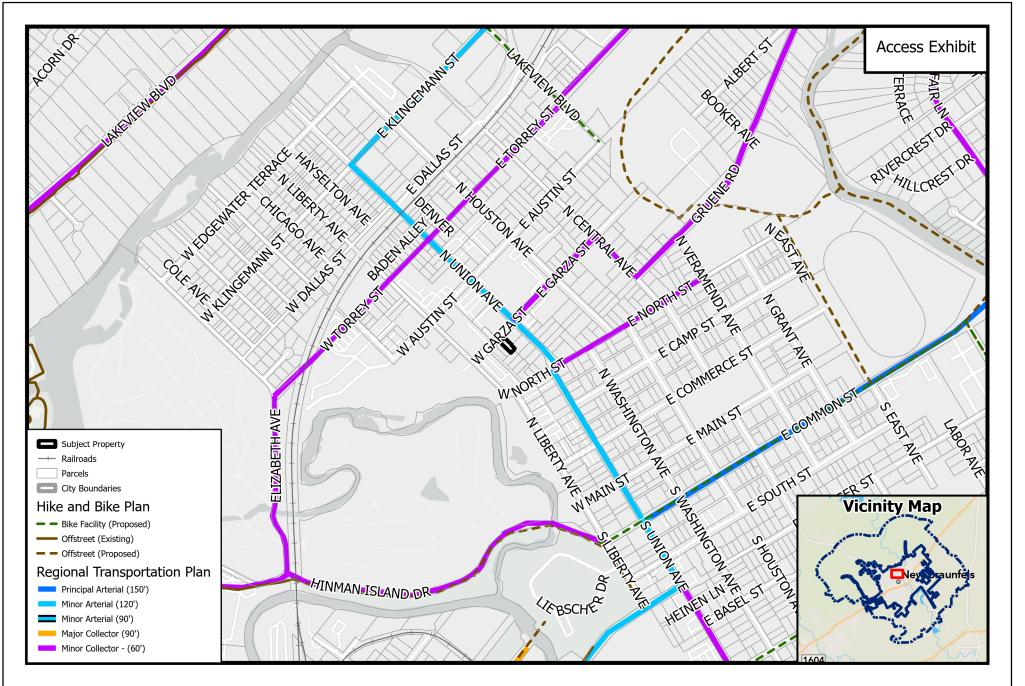





0 90 180

Path: Y:\ZoneChange & SUPs\2023\SUP23-228 - 135 W Garza - SUP for

Source: City of New Braunfels Planning Date: 6/6/2023

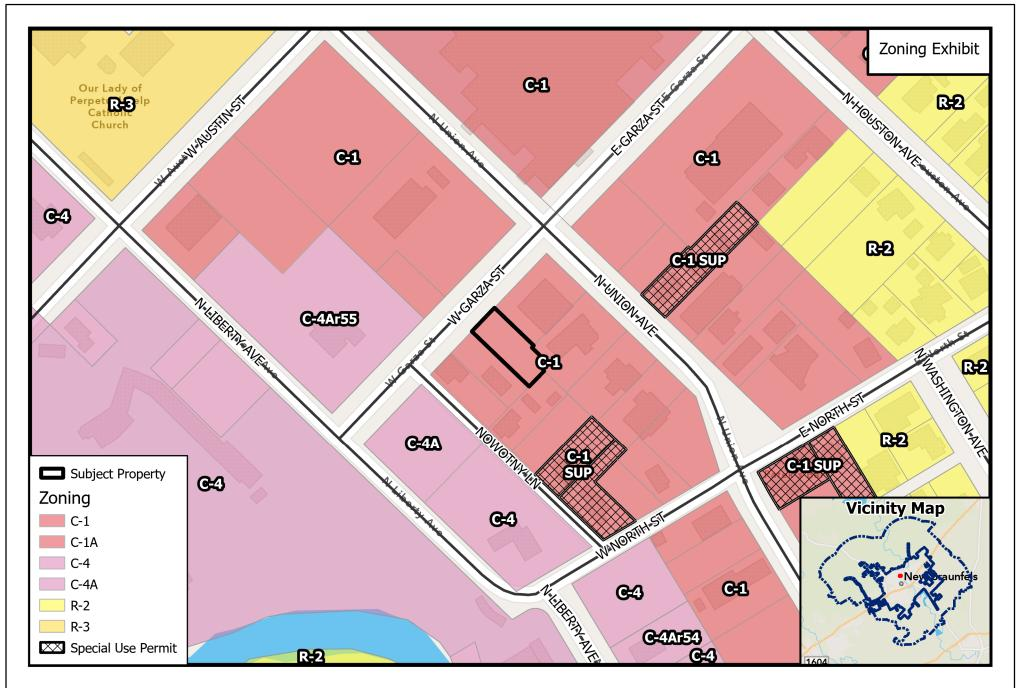






Path: Y:\ZoneChange & SUPs\2023\SUP23-228 - 135 W Garza - SUP for

Source: City of New Braunfels Planning Date: 6/6/2023





0 90 180

Path: Y:\ZoneChange & SUPs\2023\SUP23-228 - 135 W Garza - SUP for

Source: City of New Braunfels Planning Date: 6/6/2023





0 90 180

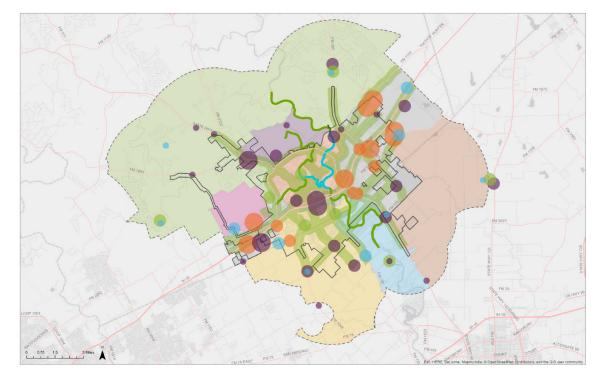
Path: P:\ZoneChange & SUPs\2023\SUP23-228 - 135 W Garza - SUP for

Source: City of New Braunfels Planning Date: 6/15/2023

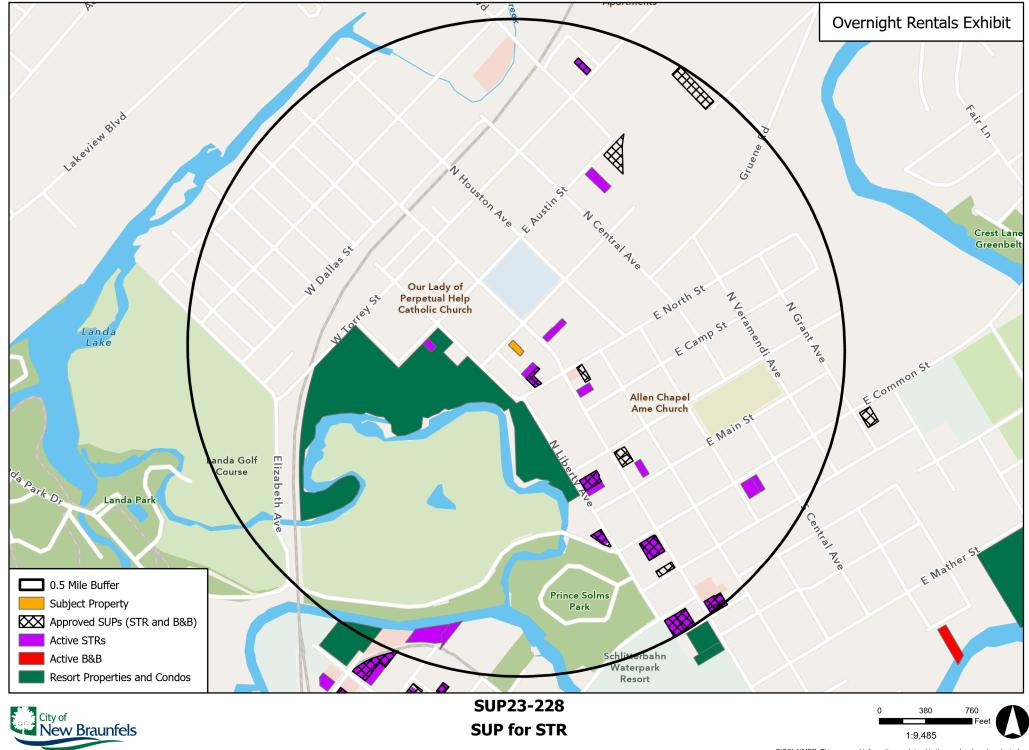


- Located in the New Braunfels Sub-Area
- Near an existing Tourist Center, Medical Center, Educational Center, and multiple Outdoor Recreation Centers

Future Land Use Map



- Action 1.3: Encourage balanced and fiscally responsible land-use patterns.
- Action 1.14: Ensure regulations do not unintentionally inhibit the provisions of a variety of flexible and innovative lodging options and attractions.



Document Path: G:\Tools\Tools\PLN_STRBB\STR and BB Tool.aprx Source: City of New Braunfels GIS Date: 6/13/2023