




CS21-0391 Portion of Elizabeth Ave ROW Abandonment

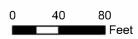








CS21-0391 Portion of Elizabeth Ave ROW Abandonment

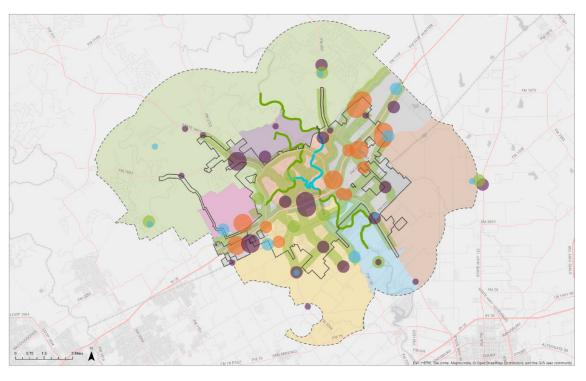






- Located in the New Braunfels Sub-Area
- Near Outdoor Recreation Center and Scenic River and Transitional Mixed-Use Corridors
- Near Existing Outdoor Recreation, Medical, Tourist/Entertainment and Market Centers

Future Land Use Map



- Action 1.3: Encourage balanced and fiscally responsible land use patterns.
- Action 1.6: Incentivize infill development and redevelopment to take advantage of existing infrastructure.