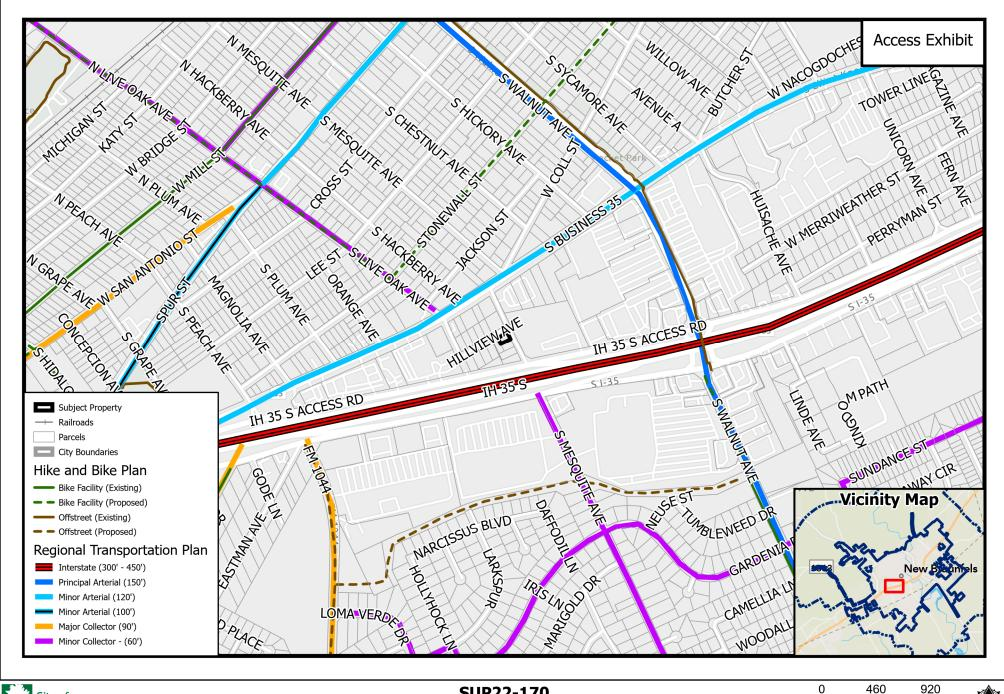




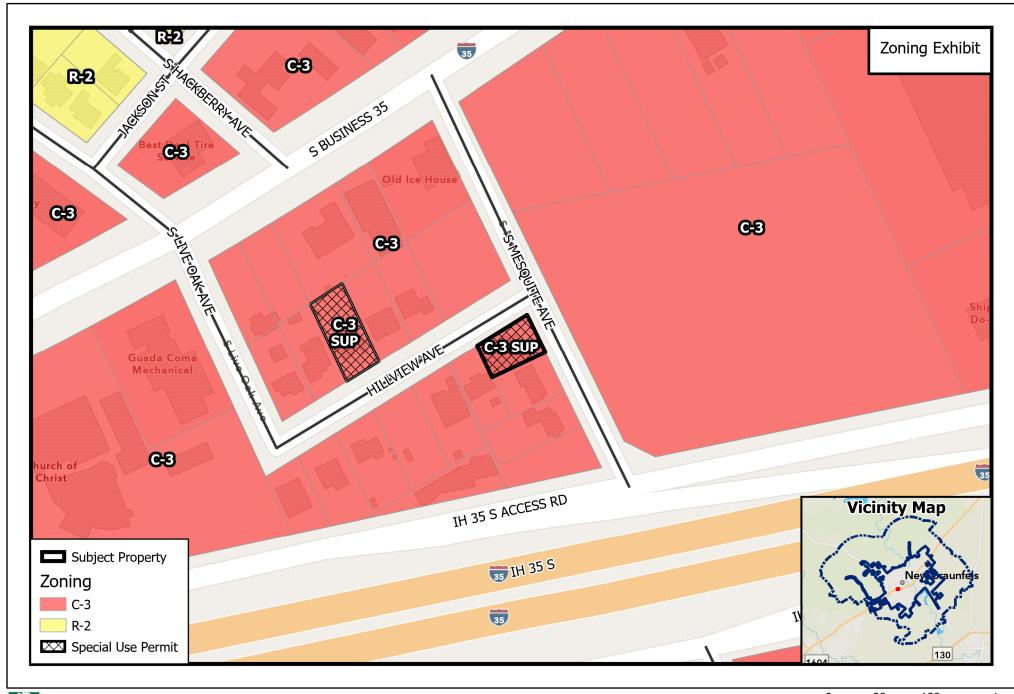
F







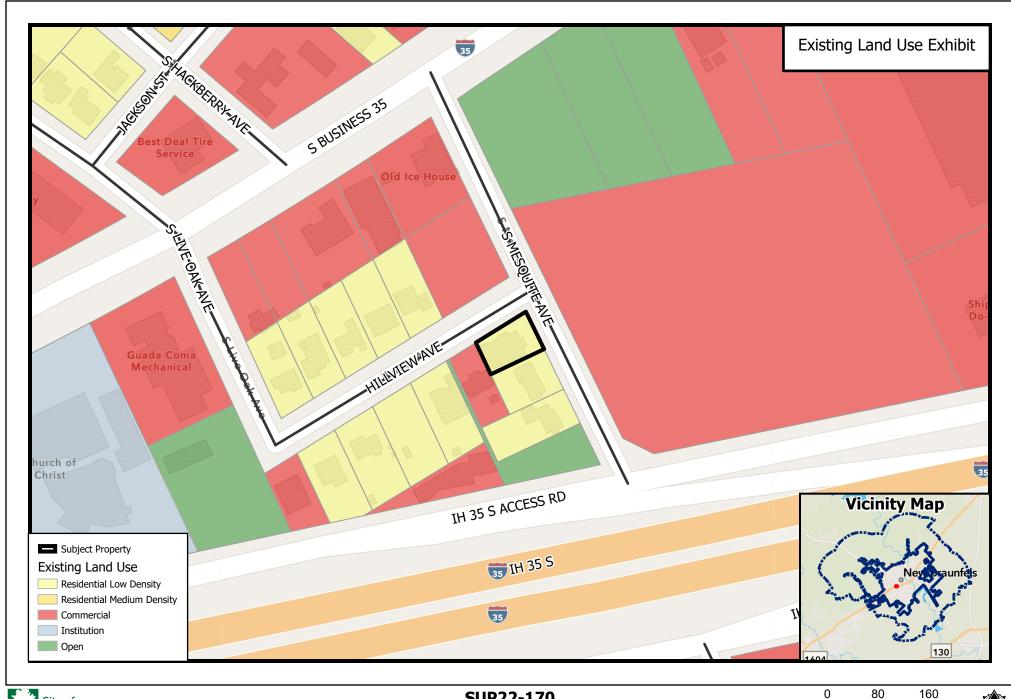
DISCLAIMER: This map and information contained in it were developed exclusively for use by the City of New Braunfels. Any use or reliance on this map by anyone else is at that party's risk and without liability to the City of New Braunfels, its officials or employees for any discrepancies, errors, or variances which may exist.





0 80 160 Feet





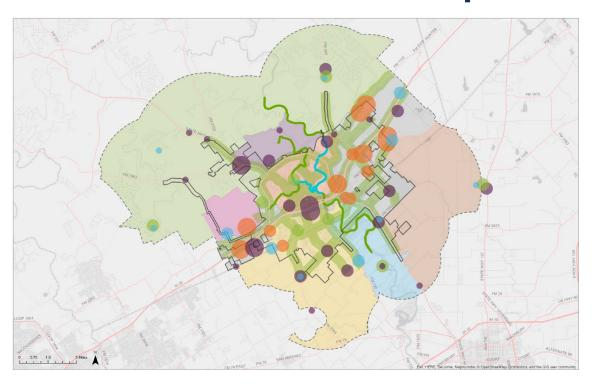




Located in the New Braunfels Sub-Area

- Near an Future Market Center.
- Between two transitional mixed-use corridors.

Future Land Use Map



- Action 1.3: Encourage balanced and fiscally responsible land use patterns.
- Action 1.14: Ensure regulations do not unintentionally inhibit the provisions of a variety of flexible and innovative lodging options and attractions.

