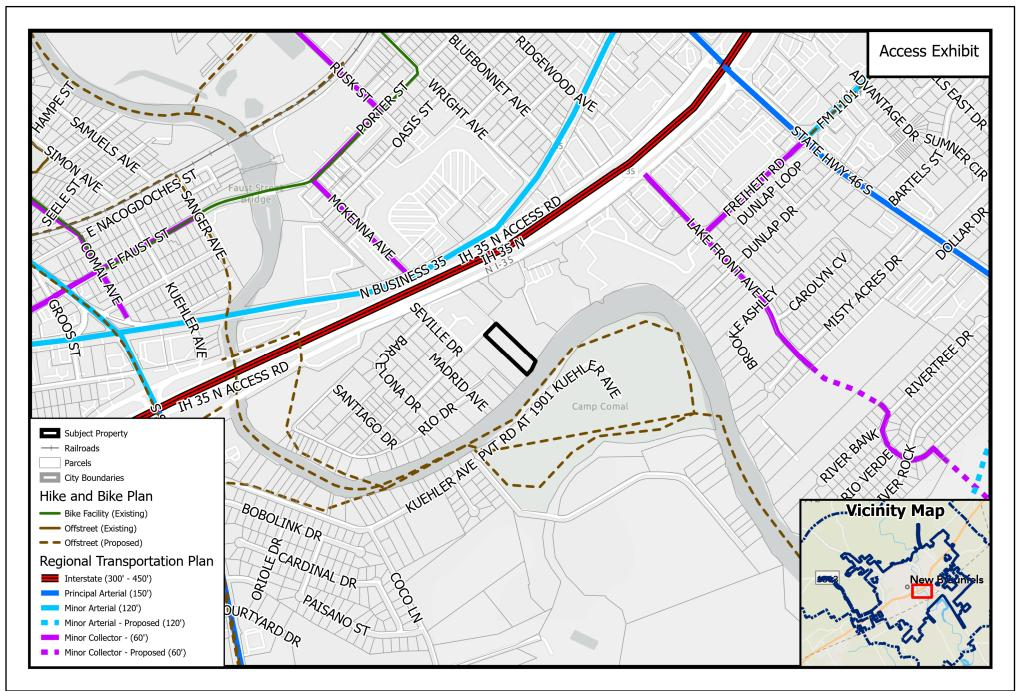


\\chfs-1\Departments\Planning\ZoneChange-SUP-Replats\2022\SUP22-165 - Sacco - 586

Source: City of New Braunfels Planning Date: 5/20/2022

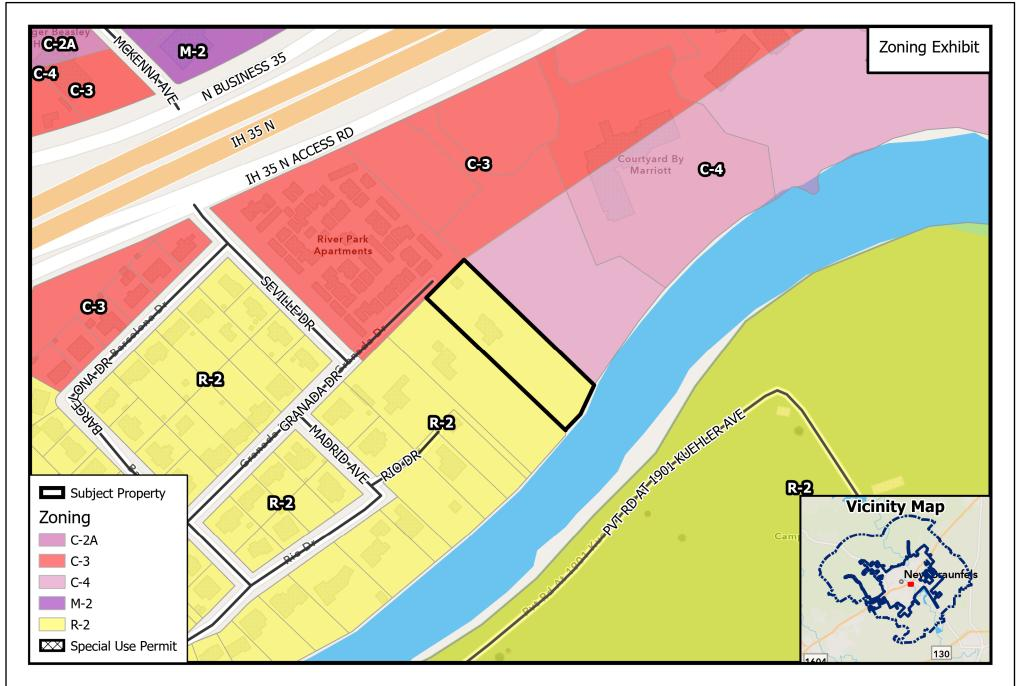







\\chfs-1\Departments\Planning\ZoneChange-SUP-Replats\2022\SUP22-165 - Sacco - 586

Source: City of New Braunfels Planning Date: 5/20/2022

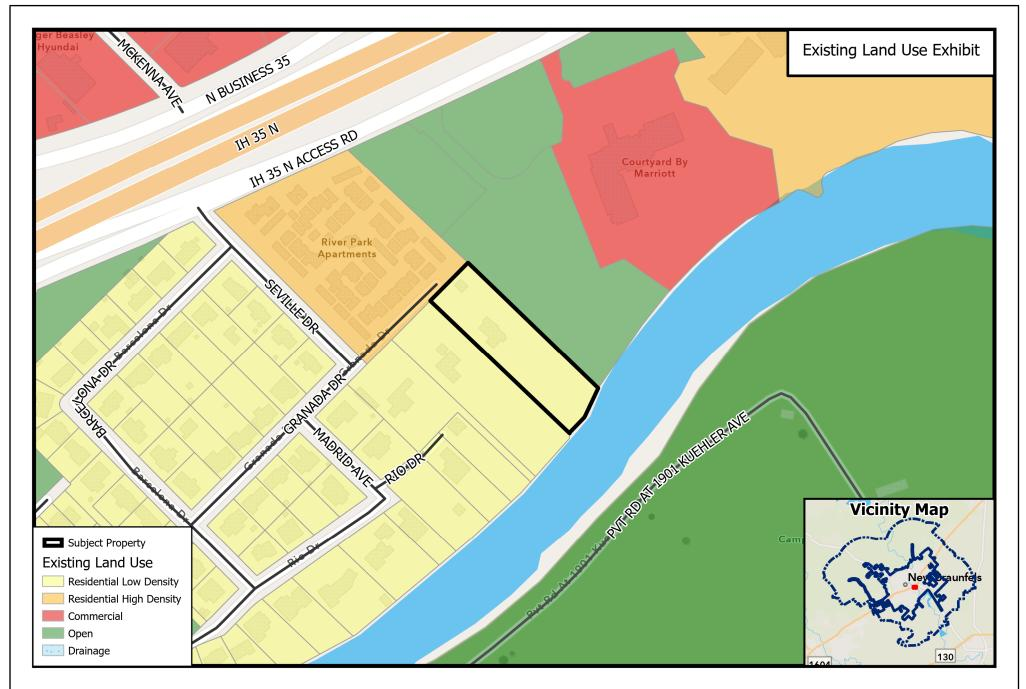







\\chfs-1\Departments\Planning\ZoneChange-SUP-Replats\2022\SUP22-165 - Sacco - 586

Source: City of New Braunfels Planning Date: 5/20/2022







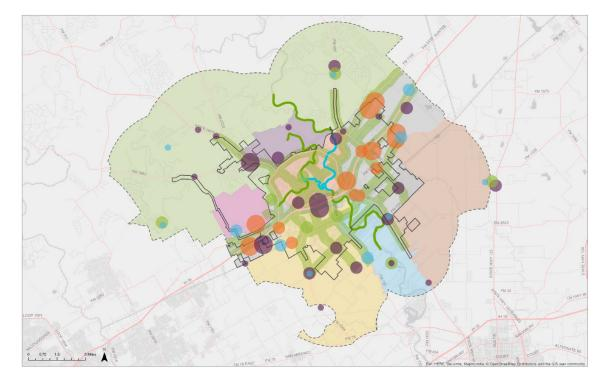
\\chfs-1\Departments\Planning\ZoneChange-SUP-Replats\2022\SUP22-165 - Sacco - 586

Source: City of New Braunfels Planning Date: 5/20/2022

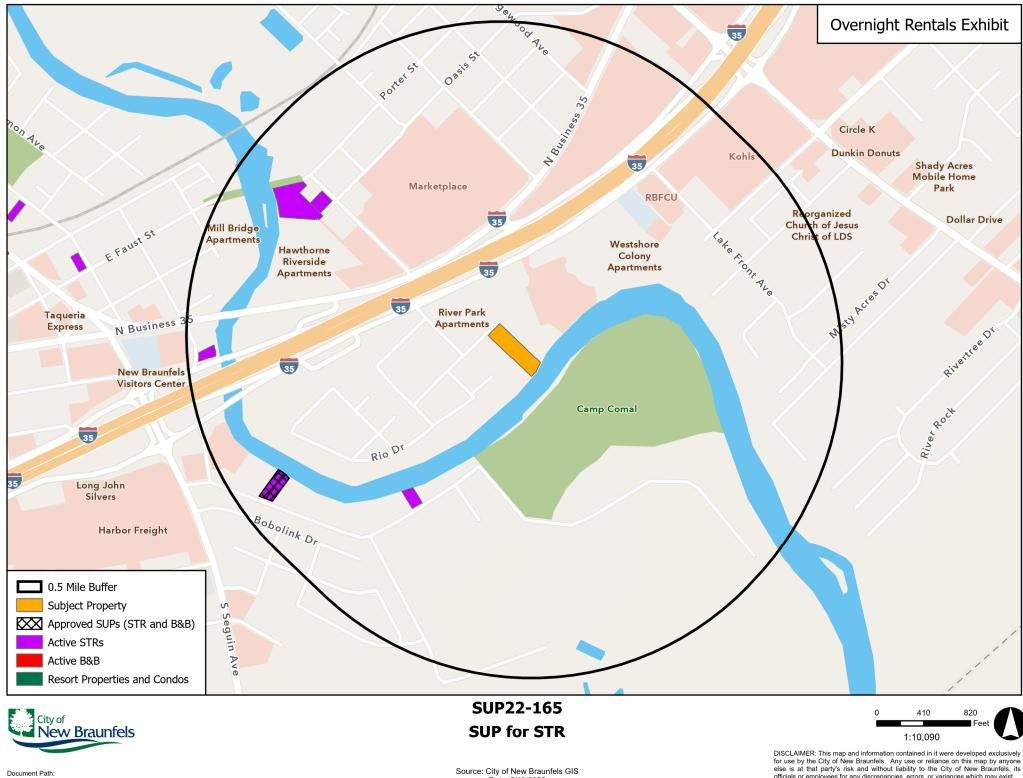


- Located in the Oak Creek Sub-Area
- Near Existing Market, Employment and Outdoor Recreation Centers
- Along Guadalupe River Recreational Corridor and near a Transitional Mixed-Use Corridor

Future Land Use Map



- Action 1.3: Encourage balanced and fiscally responsible land use patterns.
- Action 1.6: Incentivize infill development and redevelopment to take advantage of existing infrastructure.
- Action 1.14: Ensure regulations do not unintentionally inhibit the provisions of a variety of flexible and innovative lodging options and attractions.
- Action 3.1: Plan for healthy jobs/ housing balance.



G:\Tools\Tools\PLN_STRBB\STR and BB Tool.aprx

Date: 5/18/2022

Encodeminate C minibulariamentation accurate and minibulariament and a deforance by anyone for use by the City of New Braunfels. Any use or reliance on this map by anyone else is at that party's risk and without liability to the City of New Braunfels, its officials or employees for any discrepancies, errors, or variances which may exist.