PLANNING COMMISSION – SEPTEMBER 8, 2021 – 6:00PM

Zoom & City Hall Council Chambers

Applicant/Owner: Land Consultants, Ltd, Co. (Caren Williams-Murch), agent for SatCharan

Holdings LLC (Ravi Sahota), owner

Address/Location: 614 & 720 W Zipp Rd

PROPOSED SPECIAL USE PERMIT – CASE #SUP21-269

The circled numbers on the map correspond to the property owners listed below. All information is from the Appraisal District Records. The property under consideration is marked as "Subject Property".


1.	ELLIS BRENDA	26.	ESCOBAR DANIEL SANTOS
2.	KRETZMEIER PAUL H	27.	STEVENSON RICHARD ROY & LAUREN MAE
3.	SCRIBNER TERI	28.	STONE GREG
4.	ZAVALA JUAN F & LINDA S	29.	SCHOENHERR DUANE & GLORIA
5.	HAMBRICK GRACE	30.	WILLIAMS JASON & DANNALYN
6.	NEW BRAUNFELS INDEPENDENT SCHOOL DISTRICT	31.	MASON JERMAINE S & TONYA S
7.	HARRISON MATTHEW T & SANDRA V	32.	YANEZ ROBERT JR & KELLI-ANNE P BARROW
8.	YOUNG GLEN & JAMIE	33.	AMESCUA KRISTIN M & CODY J YORK
9.	PROFFITT ROBERT S & JENNIFER M	34.	KOKKEBY SEAN & STEPHANIE
10.	CRISSY ANGELA G & JOANN M HOLLIDAY	35.	GERELL-STILES APRIL R & GREGORY E STILES
11.	CAVAZOS JESUS ELI & MELISSA DENISE	36.	BUSHBY FRANCIS RUSSELL & SYLVIA LEA
12.	KLEIN JANET WALL	37.	GUNN BARBARA
13.	GUILLEN KRISTEN	38.	MOORE ROBERT EUGENE & MONICA C
14.	HAHN AARON	39.	WARD LEE ALAN & KIMBERLEY MARIE
15.	MARES EILEEN R	40.	RITSON BARBARA S & GREGG E
16.	RIDGEMONT HOME OWNERS ASSOCIATION INC	41.	MELVIN LISA D
17.	ROBLES TOM R & PAULA MERRILL ROBLES	42.	SOLIS HECTOR JR & CLAUDIA R
18.	GUERRA-TREVINO NORMA & RUBEN TREVINO	43.	RODRIGUEZ ROBERT LEE & NAISHCA MARIE MOODY
19.	SCOTT RANDY J & LISA M	44.	RUNDELL BRENDON M & LOURDES
20.	BRAY DEBORAH E	45.	WINBERG BRYAN
21.	HOOKER CLINTON DAVID & KATHERINE J	46.	FREKING JONATHAN & SHYANN MORGAN
22.	WOLF ANDREW S & DALLAS	47.	TOWNSEND JONATHAN ANDREW & HANNAH MICHELE
23.	VALENZUELA MARTHA	48.	RAYGOZA BRENDAN C
24.	PULTE HOMES OF TEXAS LP	49.	DAVIS MEGAN L & TEXAS J

25. CANTON CHRISTOPHER MICHAEL & JYOTI KAY CANTON 50. FLASHER MARIA L & BENJAMIN M



Source: City of New Braunfels Planning Date: 8/24/2021



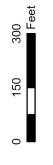



DISCLAIMER: This map and information contained in it were developed exclusively for use by the City of New Braunfels. Any use or reliance on this map by anyone else is at that party's risk and without liability to the City of New Braunfels, its officials or employees for any discrepancies, errors, or variances which may exist.

City of New Braunfels



SUP21-269







Date: 8/24/2021