




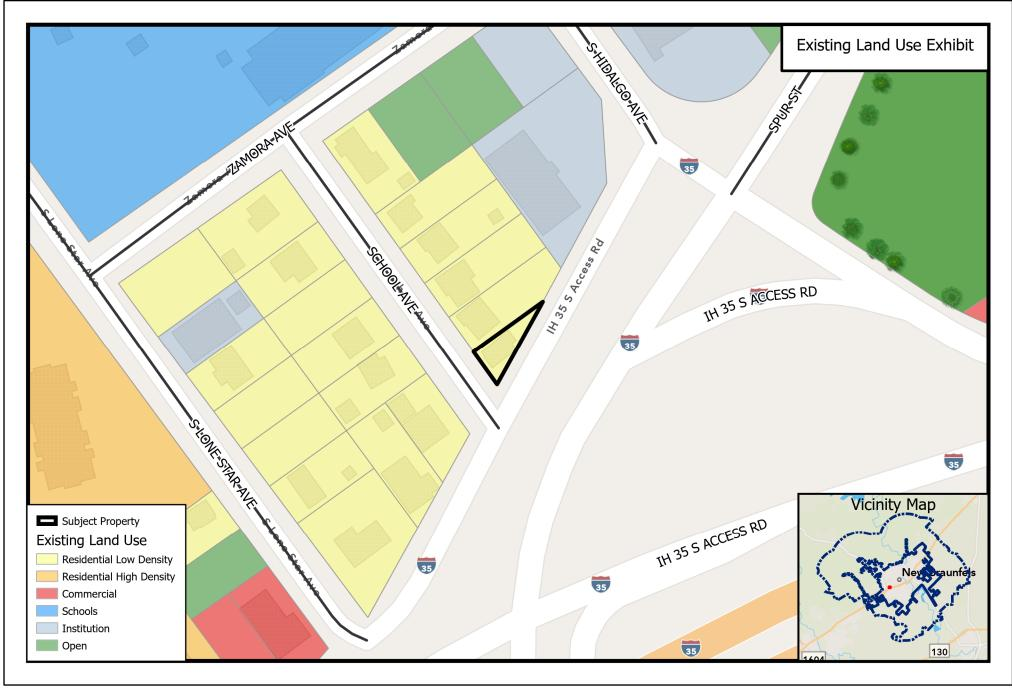
SUP21-0267 **Special use permit for Short Term Rental**



DISCLAIMER: This map and information contained in it were developed exclusively for use by the City of New Braunfels. Any use or reliance on this map by anyone


else is at that party's risk and without liability to the City of New Braunfels, its officials or employees for any discrepancies, errors, or variances which may exist.







SUP21-0267 **Special use permit for Short Term Rental**



DISCLAIMER: This map and information contained in it were developed exclusively for use by the City of New Braunfels. Any use or reliance on this map by anyone

else is at that party's risk and without liability to the City of New Braunfels, its officials or employees for any discrepancies, errors, or variances which may exist.

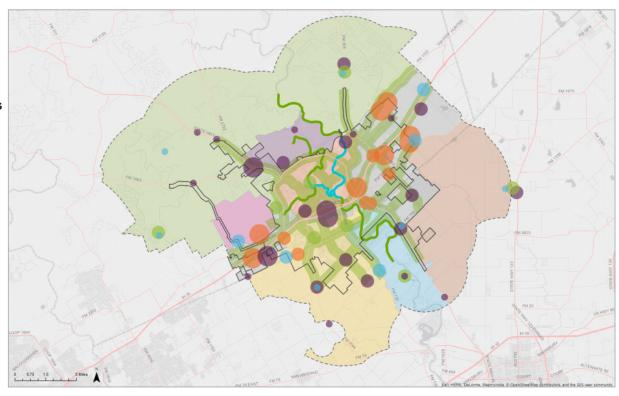


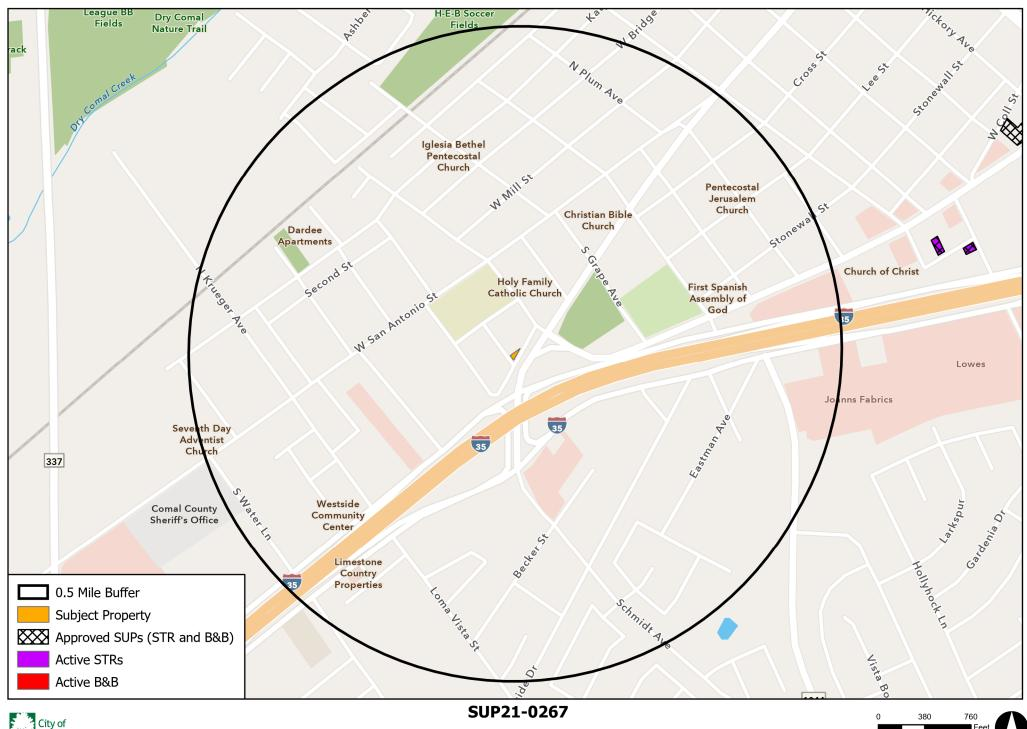


• In the oak Creek Sub Area

- Near existing Civic and Outdoor Recreation Centers
- Near future Market Center and Transitional Mixed-Use Corridors
- Action 1.3: Encourage balanced and fiscally responsible land use patterns.
- Action 1.14: Ensure regulations do not unintentionally inhibit the provision of a variety of flexible and innovative lodging options and attractions.

Future Land Use Map







Short Term Rental Map

