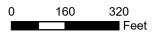




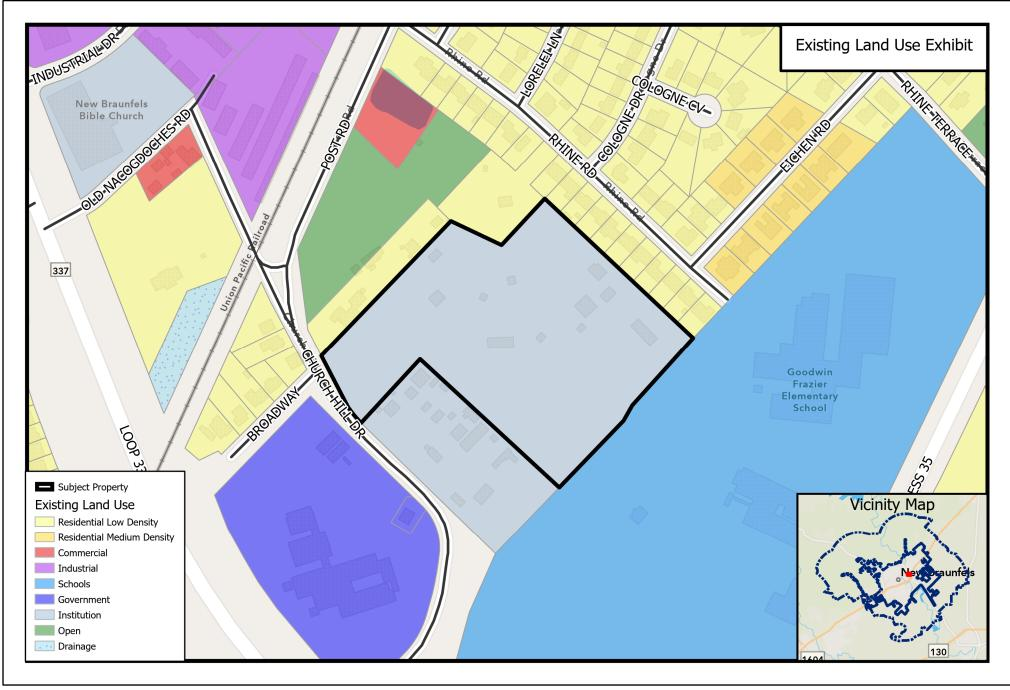
SUP21-305 Special use permit for short term rental



DISCLAIMER: This map and information contained in it were developed exclusively for use by the City of New Braunfels. Any use or reliance on this map by anyone

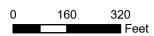
else is at that party's risk and without liability to the City of New Braunfels, its officials or employees for any discrepancies, errors, or variances which may exist.







SUP21-305 Special use permit for short term rental



DISCLAIMER: This map and information contained in it were developed exclusively for use by the City of New Braunfels. Any use or reliance on this map by anyone


else is at that party's risk and without liability to the City of New Braunfels, its officials or employees for any discrepancies, errors, or variances which may exist.







SUP21-305 1370 Churchhill Dr

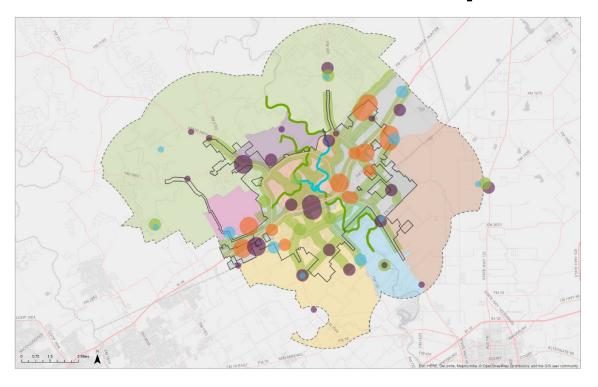






- Located in the Oak Creek Sub-Area
- At the intersection of two Transitional Mixed-Use Corridors
- Within Existing Employment, Market, Civic and Education Centers
- Within a Future Employment Center

Future Land Use Map



- Action 1.3: Encourage balanced and fiscally responsible land use patterns.
- Action 1.14: Ensure regulations do not unintentionally inhibit the provision of a variety of flexible and innovative lodging options and attractions.
- Action 3.22: Encourage venues within walking distance of neighborhoods and schools.
- Action 3.35: Support local non-profits whose mission includes Comprehensive Plan goals.